

# India Meteorological Department (Ministry of Earth Sciences)

# HOURLY UPDATE ON CYCLONIC STORM 'TAUKTAE' OVER SAURASHTRA

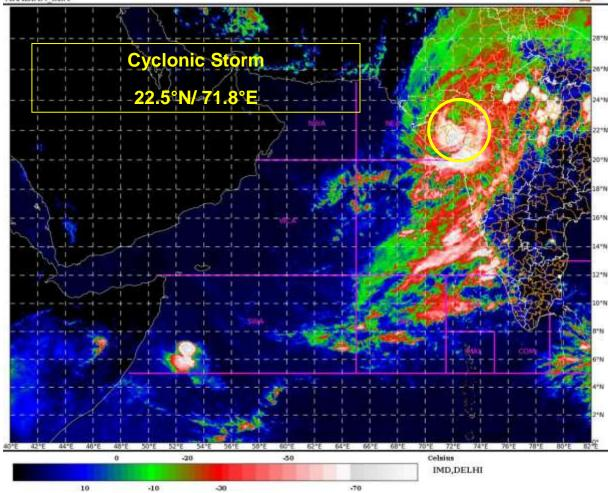
## **BULLETIN NO. 29**

DATE: 18-05-2021 TIME OF ISSUE: 1530 HRS IST

DATE/TIME (IST) OF	BASED ON 18-05-2021 (1430 HRS IST)
OBSERVATION	
LOCATION	THE CYCLONIC STORM 'TAUKTAE' LAY CENTRED AT 1430 HRS
LATITUDE/LONGITUDE	IST OF 18 <sup>TH</sup> MAY 2021 OVER SAURASHTRA, NEAR LAT. 22.5°N
	AND LONG. 71.8°E, ABOUT <b>190</b> KM SOUTH-SOUTHWEST OF
	DEESA, 105 KM SOUTH-SOUTHWEST OF AHMEDABAD AND 35
	KM SOUTHWEST OF SURENDRANAGAR.
CURRENT INTENSITY NEAR CENTRE	75-85 KMPH GUSTING TO 95 KMPH
PAST MOVEMENT	MOVED NORTH-NORTHEASTWARDS WITH A SPEED OF 18 KMPH DURING PAST 06 HOURS.
FORECAST MOVEMENT	IT WOULD FURTHER MOVE NORTH-NORTHEASTWARDS AND
AND INTENSITY	WEAKEN GRADUALLY INTO A DEEP DEPRESSION DURING
	NEXT 06 HOURS.
	LIGHT TO MODERATE RAINFALL AT MANY PLACES WITH
FORECAST RAINFALL	HEAVY TO VERY HEAVY FALLS AT ISOLATED PLACES OVER
	GUJARAT REGION AND SAURASHTRA ON 18 <sup>TH</sup> MAY.
FORECAST WIND SPEED	GALE WIND SPEED REACHING 80-90 KMPH GUSTING TO 100
(KMPH)	KMPH IS LIKELY TO PREVAIL OVER GULF OF KHAMBAT &
	ADJOINING NORTHEAST ARABIAN SEA DURING NEXT 06
	HOURS. IT IS LIKELY TO REDUCE GRADUALLY THEREAFTER.
	SQUALLY WIND SPEED REACHING 40-50 GUSTING TO 60 KMPH
	ALONG & OFF EXTREME NORTH MAHARASHTRA COAST
	DURING NEXT 06 HOURS.
	GALE WINDS SPEED REACHING 80-90 KMPH GUSTING TO 100
	KMPH LIKELY TO PREVAIL OVER AMRELI, BHAVNAGAR,
	BOTAD, 70-80 KMPH GUSTING TO 90 KMPH OVER
	SURENDRANAGAR, RAJKOT, ANAND, SOUTH AHMEDABAD: 55-
	65 KMPH GUSTING TO 75 KMPH OVER DIU, GIR SOMNATH,
	JUNAGARH, KHEDA, BHARUCH, JAMNAGAR, PORBANDAR &
	MORBI DURING NEXT 06 HOURS AND GRADUALLY DECREASE THEREAFTER.
	SQUALLY WIND SPEED REACHING 45-55 KMPH GUSTING TO 65
	KMPH LIKELY TO PREVAIL ALONG AND OFF DADRA, NAGAR
	HAVELI, DAMAN, VALSAD, NAVSARI, SURAT, DISTRICTS AND
	35-45 KMPH GUSTING TO 55 KMPH OVER DEVBHOOMI

	DWARKA & KUTCH DURING NEXT 06 HOURS AND GRADUALLY DECREASE THEREAFTER.  SQUALLY WIND SPEED REACHING 45-55 KMPH GUSTING TO 65 KMPH IS LIKELY TO PREVAIL OVER SOUTH RAJASTHAN FROM THE EVENING OF 18 <sup>TH</sup> TILL 19 <sup>TH</sup> EARLY MORNING.
FORECAST STORM	TIDAL WAVE ABOVE ASTRONOMICAL TIDE IS LIKELY TO
SURGE	INUNDATE COASTAL AREAS DURING NEXT 03 HOURS, AS PER DETAILS BELOW: ABOUT 1-2 METER (M) OVER ANAND, AMRELI, GIR SOMNATH, DIU & BHAVNAGAR, BHARUCH, SOUTHERN PARTS OF AHMEDABAD DURING NEXT 03 HOURS.
DEALIGED WEATHED	
REALISED WEATHER	WIND REPORTED AT 1430 HOURS IST OF 18.05.2021: SURAT: 38 KMPH, BHAVNAGAR: 55 KMPH, RAJKOT: 48 KMPH AND AHEMADABAD: 70 KMPH
GUJARAT & DIU	RAINFALL IN CM (REPORTED DURING 0830 HOURS IST OF 17.05.2021 TO 0830 HOURS IST OF 18.05.2021): BAGASARA (AMRELI DISTT): 21.2 CM, SURAT- 9.3 CM, DIU: 8.6 CM, BHAVNAGAR: 7.8 CM, AMRELI — 12.5, GIR GADHADA (GIR SOMENATH)-18.5, UNA (GIR SOMENATH): 17.5 CM, UMERGAM (VALSAD): 18.3 CM, SAVARKUNDLA (AMRELI): 16.7 CM, PALITANA (BHAVNAGAR): 15.8 CM, AMRELI (AMRELI): 131 CM, MAHUA (BHAVNAGAR): 12.8 CM, RAJULA (AMRELI): 12.7; KHAMBHA (AMRELI): 12.7 CM, BABRA (AMRELI): 12.7 CM, GADHDA (BOTAD): 10.5 CM, VISAVDAR (JUNAGARH): 9.7 CM, UMRALA (BHAVNAGAR): 8.5 CM, DHARI (AMRELI): 7.2 CM, BHAVNAGAR (BHAVNAGAR): 7.1 CM, JESAR (BHAVNAGAR): 6.8 CM.







# OBSERVED AND FORECAST TRACK ALONGWITH CONE OF UNCERTAINTY OF CYCLONIC STORM "TAUKTAE" OVER SAURASHTRA BASED ON 0600 UTC OF

18<sup>TH</sup> MAY, 2021



DATE/TIME IN UTC IST=UTC + 0530

L: LOW PRESSURE AREA

WML: WELL MARKED LOW PRESSURE AREA

D: DEPRESSION (17-27 KT)

DD: DEEP DEPRESSION (28-33 KT) CS: CYCLONIC STORM (34-47 KT)

SCS: SEVERE CYCLONIC STORM (48-63KT)

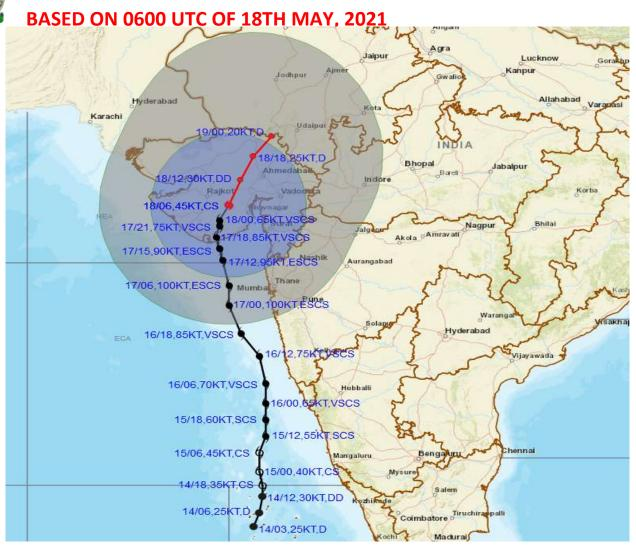
VSCS: VERY SEVERE CYCLONIC STORM (64-89 KT)

ESCS: EXTREMELY SEVERE CYCLONIC STORM (90-119 KT)

SuCS: SUPER CYCLONIC STORM (≥ 120 KT)



OBSERVED AND FORECAST TRACK ALONGWITH QUADRANT WIND DISTRIBUTION OF CYCLONIC STORM "TAUKTAE" OVER SAURASHTRA



DATE/TIME IN UTC IST=UTC + 0530

L: LOW PRESSURE AREA

WML: WELL MARKED LOW PRESSURE AREA

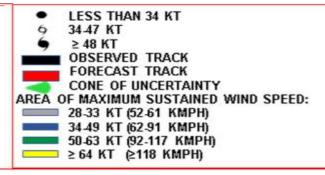
D: DEPRESSION (17-27 KT)
DD: DEEP DEPRESSION (28-33 KT)

CS: CYCLONIC STORM (34.47 KT) SCS: SEVERE CYCLONIC STORM (48.63KT)

VSCS: VERY SEVERE CYCLONIC STORM (64-89 KT)

ESCS: EXTREMELY SEVERE CYCLONIC STORM (90-119 KT)

SuCS: SUPER CYCLONIC STORM № 120 KT)



#### IMPACT OVER THE SEA

MSW (knot/kmph)	Impact	Action
28-33 (52-61)	Very rough seas	Total suspension of fishing operations
34-49 (62-91)	High to very high seas	Total suspension of fishing operations
50-63 (92-117)	Very high seas	Total suspension of fishing operations
≥ 64 (≥118)	Phenomenal	Total suspension of fishing operations

### HEAVY RAINFALL WARNING FOR GUJARAT STATE TILL 0830 HOURS IST OF 19<sup>TH</sup> MAY



HEAVY RAINFALL WARNING FOR GUJARAT STATE FROM 0830 HOURS IST OF  $18^{\text{TH}}$  TO 0830 HOURS IST OF  $19^{\text{TH}}$  MAY

### WIND WARNING FOR GUJARAT STATE FOR NEXT 06 HOURS

